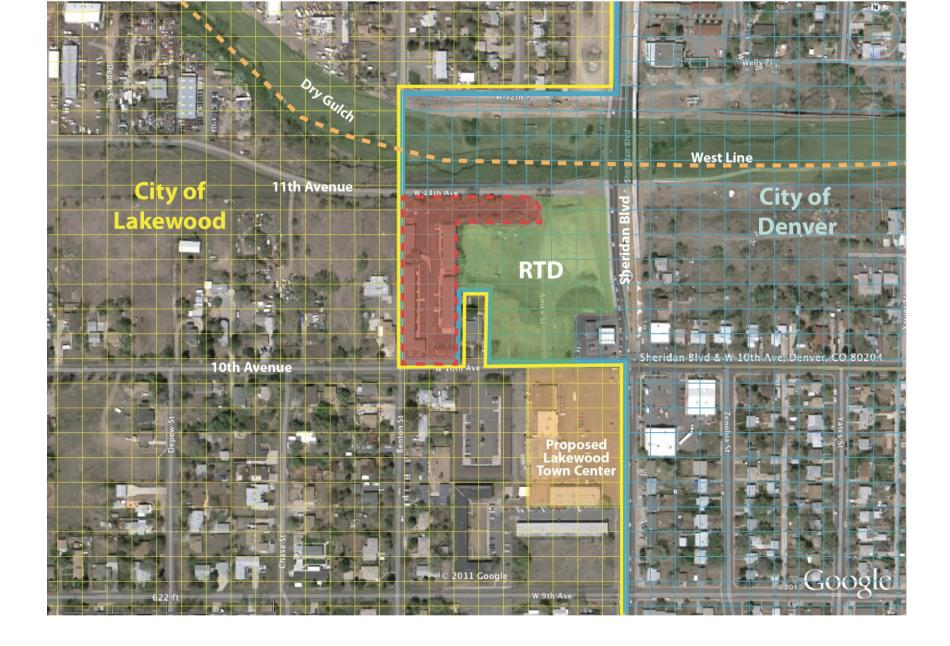
NEWSED/ULC Housing Colorado Design Charette

October 2011





• Pre-RTD

ng Structure

• West 11th & Dry Gulch







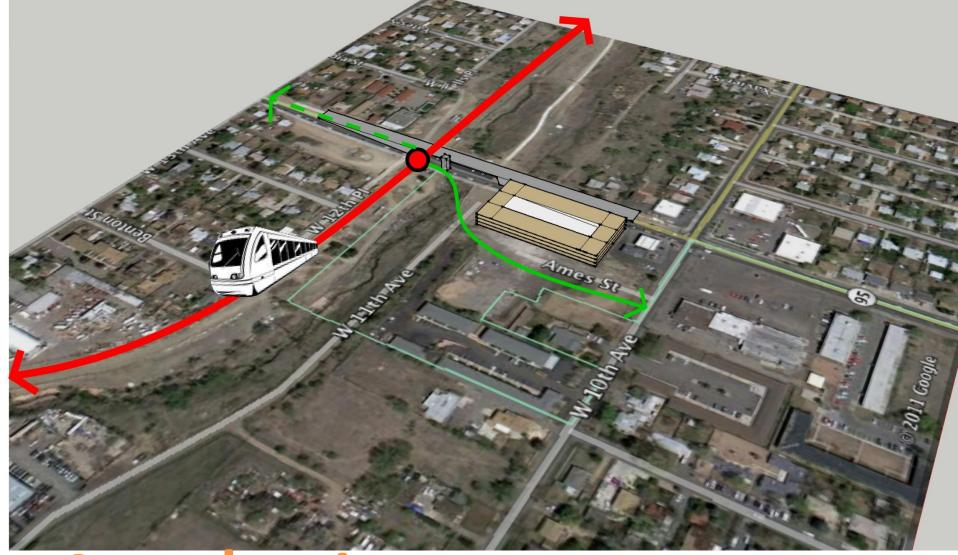


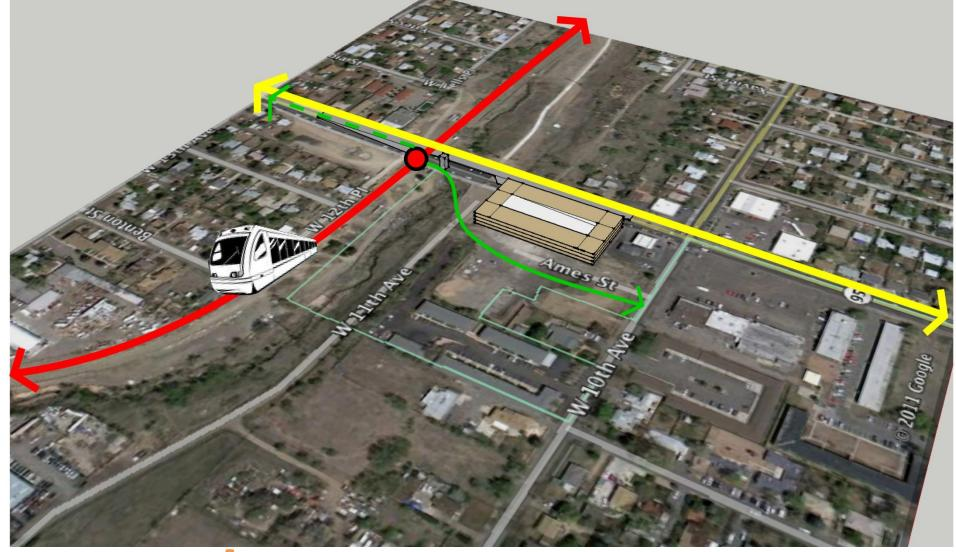


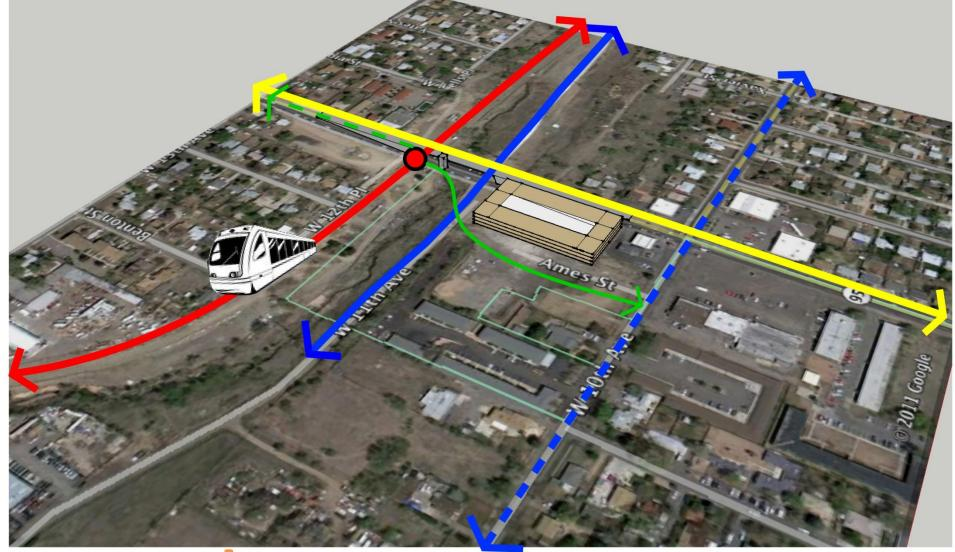


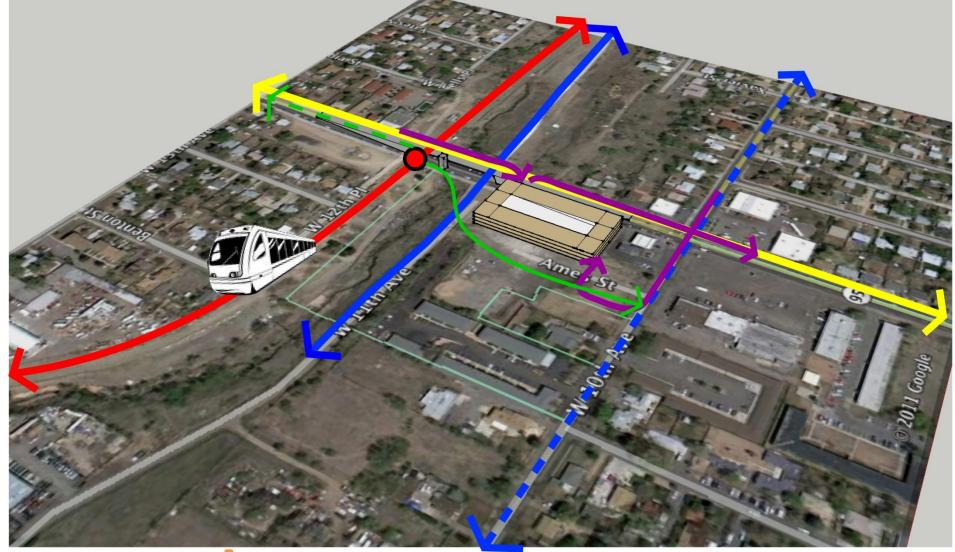




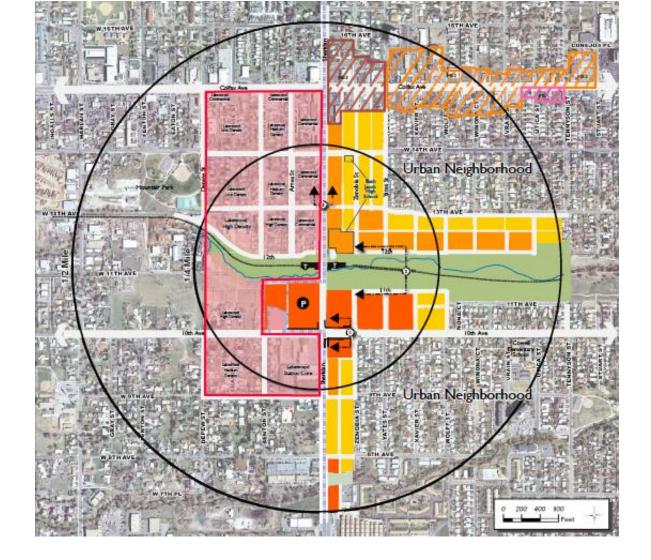




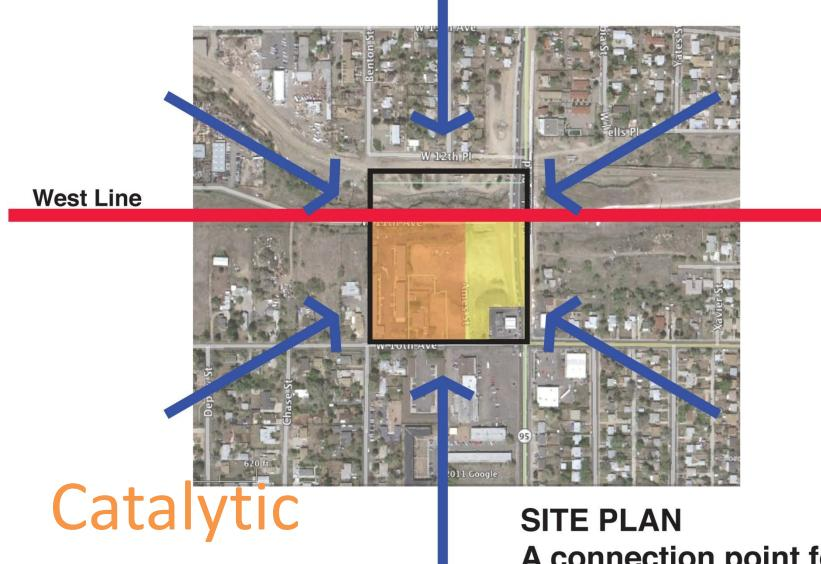








Denver and Lakewood helped to facilitate sustainable, high quality infill and redevelopment projects near the West Corridor stations through rezoning and the creation of Station Area Plans. The visions for Denver and Lakewood are compatible with an Urban Center of higher density residential, commercial and office uses with strong multi-modal connections. Lakewood Gulch is envisioned to be a transit corridor active with bicycles and pedestrians, with the trail network from Downtown Denver to the foothills.



A connection point for the larger community

Train

Encourage the larger community to interact with the site development

People to and from the train station

Cars in and out

Google

The gulch is an amenity. The site will engage the natural environment -A river walk.

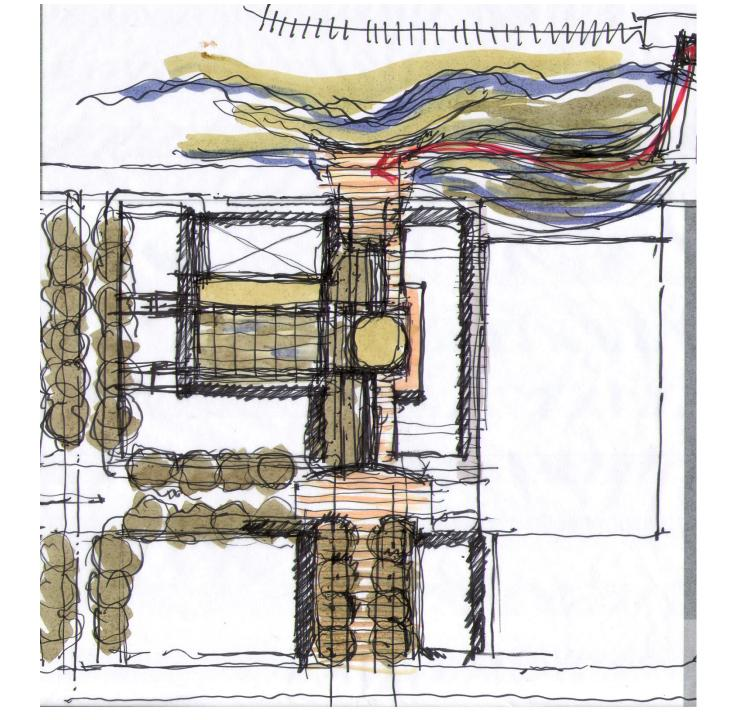
Google

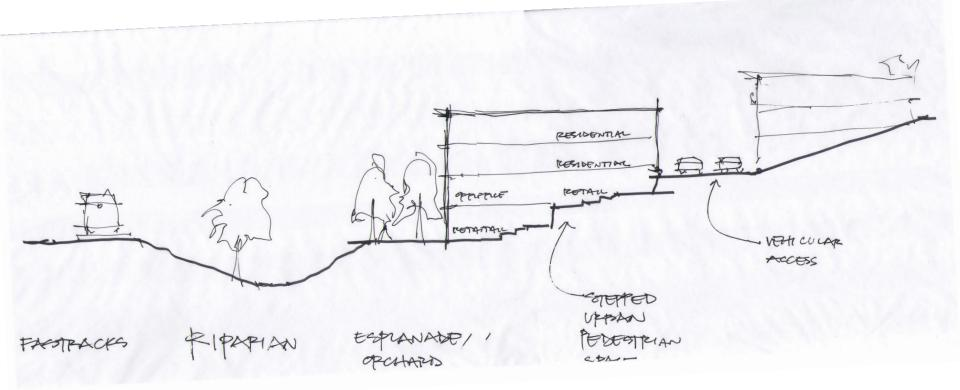
An urban street grid



Pedestrian friendly green streets









Master Site Plan



This parcel is included in this RFP although not reflected on ALTA survey at this time

Phase 1A (SW view) – RFP subject



Phase 1B (future)

Proposed Master Site Final Buildout (view to the SW)



View to the Northwest



Proposed Master Site at Buildout - View to the North